

ANNEX 14 2

ENGINEER RECONNAISSANCE REPORT

Issuing Unit: Hdgs 540th Hngr Regt Place: A.P.O.4755 pate and Hour of Issue: 190900B Sept 43

No. 2-1 Maps: Italy 1/50,000, sheets#1971. 198111. 1981V. 1. Following is explanatory legend for accompanying overlay: (1)-H30 Ponton Bridge. (2)-wooded Area, hard standing, bivouae for approx one (1) re giment. (3)-New road, dirt, two (2) way traffic, through open field. (4)-One (1) way bridge, concrete, thirty (30) feet long. H10. (5)-Two (2) way dirt road, good condition. (6)-swamp. (7)-swamp. (8)-stone bridge, thirty (30) geet long, height above water five (5) feet, width of roadway eight (8) geet, good condition . any army load. (9)-sand road, two (2) way, fair. (10)-Ration and gas dump (45th piv.) (11)-H30 Ponton Bridge. (12)-Two (2) way, dirt road, fair. (13)-concrete bridge, fifty (50) feet long, five (5) span, eight (5) feet wide, height above water twelve (12) feet, good condition, any Army load.

For The commanding officer:

Edward L. Fizdale Capt. CE S-2

Reproduced at the National Archives

ANNEX M 3

CONFIDENTIAL

HEADQUARTERS 54OTH ENGL EER REGI ENT A.P.O.#758

151915B Sept 43

No. 6-1

Subject: Engineer Road and Bridge Reconnaissance.

To

DECLASSIFIED

MARA Late 12/2/05

Authority 7350/7

BPD

: Office of The Engineer, VI Corps, A.P.O.#306.

1. Submitted herewith road and bridge reconnaissance on area indicated on accompanying overlay as requested.

2. Legend- (Refer to accompanying overlay Map Reference-Italy 1/50,000, Sheet #197 1.)

1. Small timber bridge-7 feet wide-4 feet long-bog on either side. Poor condition.

2. Concrete arch culvert-bridge-will carry any army load. Eight feet wide. 3. Same as above.

4. Same as above. 5. Two story coment house. Good but limited wooded bivouac.

6. Open field, wooded, large trees, an approximately one battalion bivouac area.

7. Concrete bridge-one span-sixty feet long-eight feet wide-fair to poor condition-estimated fifteen ton-canal graded on each side-fill 10 feet high.

A. Narrow one way road at B bog-impassable-is by-passed thru field for about fifty yards. C. One way trail to beach can be two way because of lack of shoulders,

sand.

D. Hard dirt and gravel road two way in good condition.

E. Fair, two way, dirt road.

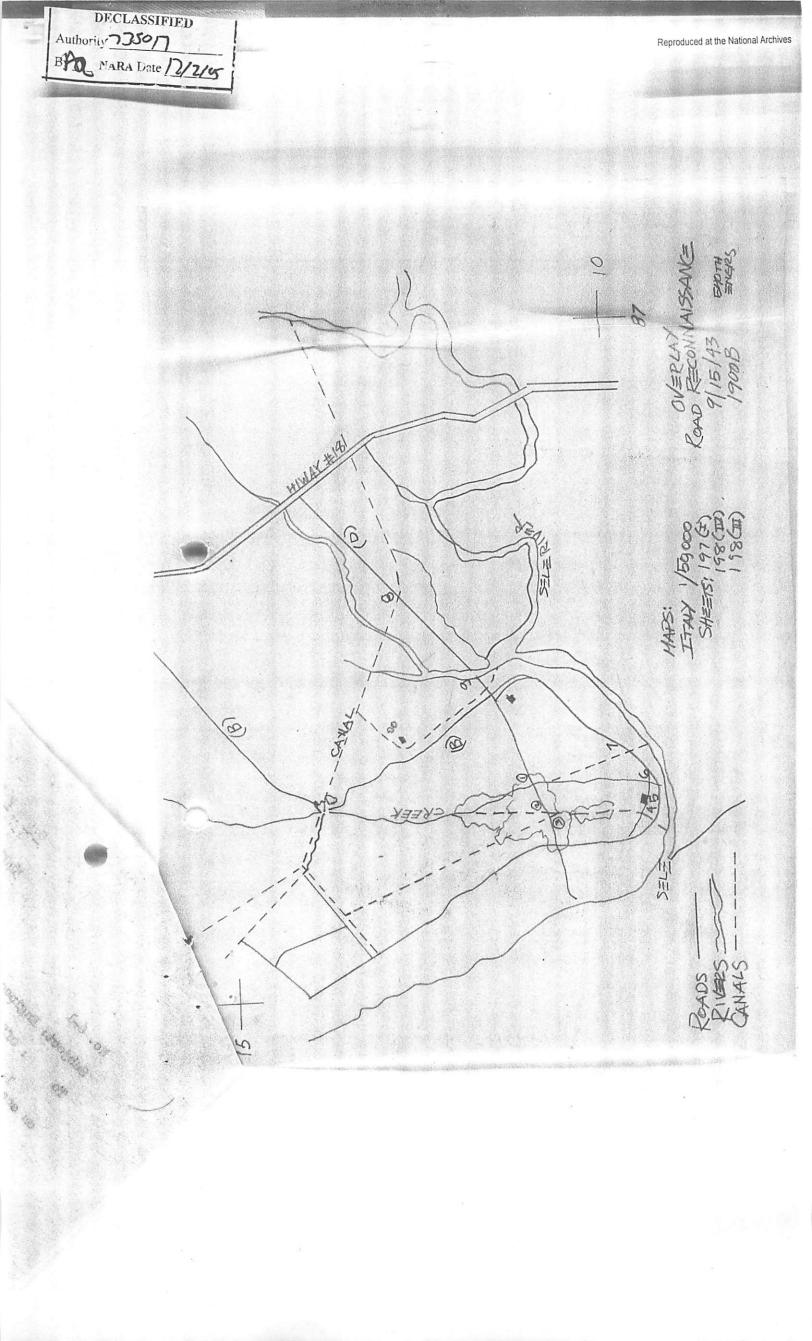
8. Concrete, crown type, crown two feet at center, ninety five feet length of bridge, center span twanty five feet, clear width 10 feet. One

way. Three span. H-30. 9. Bridge concrete, length 50 feet, width 18 feet, height above water 8 feet. Four 10" by 16" concrete stringers. Actual span 25 feet. H-30 10. Concrete bridge, length of span 30 feet, 12 feet above water, 10 feet wide, deck 6 ", three ten by twenty inch concrete stringers, bank to head for the stringers. bank 60 feet. H-20.

11. Concrete bridge, length of span 35 feet, height above water ten feet width 18 feet, concrete deck 10", four ten inch by twentyfour inch concrete stringers, bankseat to bankseat 60 feet, H-30.

For the Commanding Officer:

Edward L. Fizdale Capt, CE. 8-2



Reproduced at the National Archives

CONFIDENTIAL

HEADQUARTERS 540TH ENGINEER REGIMENT A.P.O. #464 Date and Hour of Issue: 201530B Sept 43

ENGINEER RECONNAISSANCE REPORT BEACH SURVEY_

Maps: Italy, 1/50,000, Sheet #198 III. No. 7-1

DECLASSIFIED

MARA Linte

Authority 7350

BPR

BEACH SOUTH (ACROPOLI) Location of center: 40 214 40" N, 2 31' 40" E. Coordinated: S847964 to S84599563. Length: 1,000 yards. Width: 30 yards.

WATER: Seaward approach clear. Water appears f airly deep just off-shore. Protected from southwest winds by neck of land jutting seaward just north of AGROPOLI. (NOTE: This reconnaissance made by army personnel and would have to be amplified and confirmed by navy personnel.)

BEACH: Sandy beach mimed with gravel. Slopes gently from water's edge to secondary road paralleling water. Southern end of beach near mouth of River Testehe is marshy and sand ledge rises approximately two feet above water. Beach is not mined and contains no wire.

EXITS: Paths suitable for vehicle exit running from beach to parallel road are located at S847961, S846958, and S845957. Secondary road which leaves Highway #18 at S871986 runs S.W. to beach line after which it follows water line to S845953. Through which stretch it is an average of only one hundred yards from water. This read in it's stretch paralleling Beach South is on a five feet fill. Inland of beach the land rises sharply to a height of two hundred and twenty metres one mile from the beach.


DUMPS: Nearest possible dump area is region bounded by Selefrone River on N., Highway #18 on E., sea on the W., and above described secondary road on S., at a distance of approximately one and three quarters miles from the beach.

ENGINEER TASKS: Dezer improvement of exits (one half hour work by D-7); construction of short section of beach roadway (four rolls of Sommerfeldt-Matting per exit); erection of beach markers.

RECOMMENDATION: Harbor of AGROPOLI is absolutely unfit for unloading of any type. It is completely enclosed by sheer cliff and inaccessible except for a narrow footpath. At waters edge is rock outcropping and almost no beach. There is one mole one hundred and fifty yards long and ten yards wide surrounded by rocks and unsuitable for unloading. BEACH SOUTH described above is only beach found between SOUTH BLUE and AGROPOLI suitable for beach unloading pending confirmation by Navy.

For the Commanding Officer:

Edward L. Fizdale Capt, CE. S-2



ANNEX 155

CONFIDENTIAL

TEGINEER RECONNAISSANCE REPORT NO. 8-1 (STAGING AHEA)

Issuing Unit: Hqs 540th Engr Regt Place: A.P.O. #464 Date and Hour of Issue: 41900A sept 43

Cakelo.

Maps: Italy 1/25,000, sheets #184 III ME, 184 IV SE. (Refer to attached overlay)

1. SURVEY OF SPECIFIED STAGING AREA.

- a. Description of Bivouac Areas and Road Network.
 (1) Generally good bituminous roadway, two way. Except for section described in (2) below.
 - (2) As indicated on overlay combination bridge and overpass demolished. On lower highway debris and fallen power lines obstruct road and keep traffic to one way at present. Approximately two (2) hours bull doging will clear this. At present vehicles with trailed load will not pass.
 - (3) Overpass partially destroyed. pebris on lower road limits to one way traffic. Can be easily cleared.
 - (4) Large cistern obstructing road must be cleared to pass traffic.
 - (5) Fairly good bivouse area. Accessible in valley. some concealment. Estimated capacity two (2) regiments.
 - (6) Park with mineral springs for water supply. Several available building adequate for one (1) company.
 - (7) Bivouac area in race track. Ten large buildings, two (2) grandstands, good drainage, grassy, wooded, twenty (20) small buildings. Estimated capacity four thousand (4,000) troops.
 - (8) Large bivouac vicinity Bagnolia Railhead. Several large buildings. Germans had magazines here which have been blown. Should accomedate 5,000 treeps.
 - (9) Large flat field near refinery. Probably bad drainage in case of rain. Estimated capacity 2,000 troops.
 - (10) Football field in Bagnoli capacity one regiment.
 - (11) Generally demolished industrial area unsuitable.
 - (12) generally unsuitable mountainous area.

Edward L. Fizdale Capt. CE S-2

HEADQUARTERS 540TH ENGINEER REGIMENT A.P.O.#464

3

ONFIDEN TIA

Date and Hour of Issue: 180900B Sept 43

Reproduced at the National Archives

31

など目の語いたな

and a subscription

Contraction of the second

ENEMY MINEFIELD REPORT

CORPS VI 540th Fngrs AREAN Mouth of sele River UNIT MAP T-taly 1/50,000 sheet #198 III LANDMARK Lookout Tower, 50 feet high, gencrete MAP REF NO8858052

La ndma rk to p-1 515 yards Azimuth 295. NO.BLOCKS IN BELT 1 4 NO.MINES IN BLOCK 7/148, 6/144, 1/277. 1 eight row. TOTAL NO. MINES 2200 13 four row, NO. ROWS IN BLOCK 3, 4, and wooden Box N. C. BOOBYTRAPPED 65 TYPE MINES TM 2, .9 (m/yd front) TYPE BOOBYTRAP ZZ 35, DZ 35. DE NSITY

Fntire field lifted by Co. "C", 540th Fngrs and mines placed DISPOSITION___ in ordnamce salvage nump and sunk at sea per VOCO Engr VI Corps

DECLASSIFIED

MARA Lote /

Authority 7350/

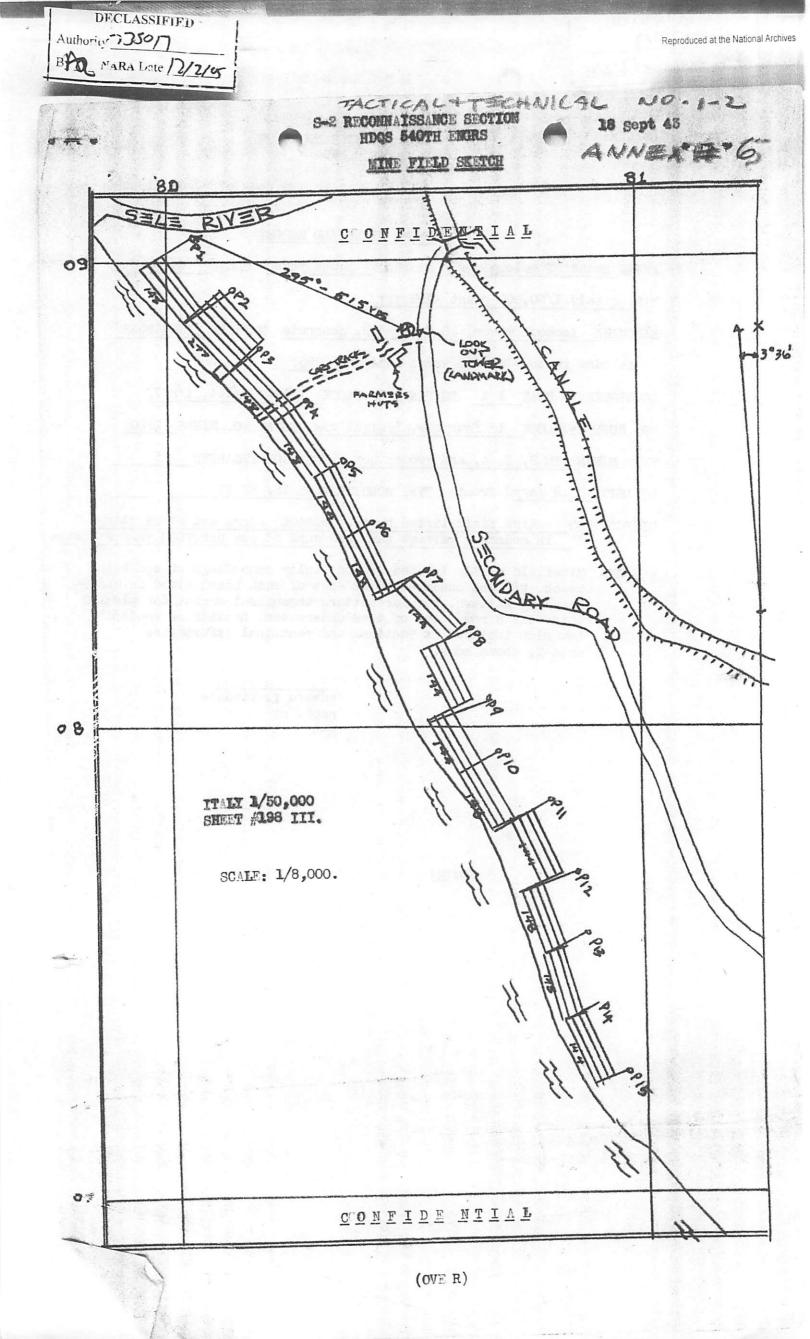
B

REMARKS Minefield easily located due to faulty camouflage of spoil on beach. Fifteen datum poles at edge of each block aided in understanding pattern. Regular pattern throughout except for Block#2 which was 8 rows, one of them underwater. Details of wooden box mine included in Tactical and Technical Information no.4-2, above hdqs.

> . -

Edward L. Fizdale capt, CE s-2

(OVFR)



DFCLASSIFIFD Authority 7350/7 BPD NARA Lote 12/2/05

ANNE X it !

dillo-

CONFIDINTIAL

INCINEER RECONNAISSANCE REPORT NO.15 8-1 (STAGING AREA)

> Issuing Unit: Hgs 540th Engr Regt Place: A.P.O.#464 Date and Hour of Issue: 41900A Sept 43

Maps: Italy 1/25,000, Sheets#184 III NE, 184 IV SE, (Refer to attached overlay)

- 1. SURVEY OF SPECIFIED STAGING AREA.
 - a. Description of Bivouac Areas and Road Network.
 (1) Generally good bituminous roadway, two way. Except for section described in (2) below.
 - (2) As indicated on overlay combination bridge and overpass demolished. On lower highway debris and fallen power lines obstruct road and keep traffic to one way at present. Approximately two (2) hours bull dozing will clear this. At present vehicles with trailed load will not pass.
 - (3) Overpass partially destroyed. Debris on lower road limits to one way traffic. Can be easily cleared.
 - (4) Large cistern obstructing road must be cleared to pass traffic.
 - (5) Fairly good bivouac areas Accessible in valley. Some concealments Estimated capacity two (2) regiments.
 - (6) Park with mineral springs for water supply. Several available buildings adequate for one (1) company.
 - (7) Bivouac area in race track. Ten large buildings, two (2) grandstands, good drainage, grassy, wooded, twenty (20) small buildings. Estimated capacity four thousand (4,000) troops.
 - (8) Large bivouac wieinityikigxod YaBagnolia Hailhead. Several large buildings. Germans had magazines here which have been blown. Should accomodate 5,000 troops.
 - (9) Large flat field near refinery. Probably bad drainage in case of rain. Estimated capacity 2,000 troops.
 - (10) Football field in Bagnoli capacity one regiment.
 - (11) Generally demolished industrial area unsuitable.
 - (12) Generally unsuitable mountainous area: Edward L. Fizdale Gapt, CE S_2